

Unreserved Real Estate Auction

Mackenzie County, AB

BIDDING OPENS: Wed, Apr 6, 2022

BIDDING CLOSES: Fri, Apr 8, 2022

UPDATED April 5, 2022 - See page 2 - Additional Terms





SE19-110-18-W5 ...160 acres - approx 150 acres cultivated Was in canola production in 2021 Access is along undeveloped road allowance on east side of property

Sale Managed by:



Head Office - Drayton Valley, AB 780-542-4337

780-834-6888 - Fairview Office

Real Estate Services by:

Moore's Agri-Trade Ltd Breton, AB 780-696-2249



Highlights of Real Estate Auction Terms

- 1. UNRESERVED: The seller has agreed to accept the highest bid regardless of price. Property will sell to the highest bidder without minimum or reserve.
- 2. AGENT OF THE SELLER: Real Estate Brokerage (Moore's Agri-Trade Ltd) acts only as agent of the seller and not as agent of the Buyer. They will provide prospective buyers with all facts known to the agent that will or may affect the marketability or value
- 3. NO WARRANTY: The Buyer shall accept the Property as-is where-is and specifically agrees that neither the Seller, Auctioneer or Realtor makes any representations or warranties of any kind as to the condition or fitness of the Property, environmental or otherwise, or any improvements thereon.
- It is the RESPONSIBILITY OF ALL BIDDERS to review all information provided, including "Property Information Package" from the Real Estate Brokerage and the terms of this auction. All information provided is meant as a guide only. Bidders shall have satisfied themselves as to the descriptions, location and condition of the property prior to bidding. If clarification is required, it is the bidder's responsibility to obtain clarification from Real Estate Brokerage prior to bidding.
- 5. **GST:** Bid price does not include any applicable GST unless announced otherwise by auctioneer.
- **DEPOSIT:** Immediately at the close of bidding the successful bidder will make a **NON REFUNDABLE** deposit payable to the real estate brokerage (as listed in the Property Information Package) in the form of a bank draft or other approved payment. Amount is listed in Property Info Package/or as announced by auctioneer.
- 7. PURCHASE CONTRACT: The Real Estate Purchase Contract that applies to each property will be available for inspection prior to the auction. Title(s) will be clear of encumbrances except those which are to remain on the title. All bidders agree that, should their bid be accepted, they will complete and be bound by the terms of the purchase contract. Buyer will pay the balance of the purchase price to their lawyer on or before Completion Day. Possession will be in accordance with the terms of the Purchase Contracts. Note: These contracts will not be subject to any buyer's conditions.

**TEAM SEKURA AUCTION MAIN SALE TERMS ALSO APPLY.



NOTE TO BIDDERS

- When registering to bid you will be required to have a Letter of Confirmation of Funds from your bank. Letter of Confirmation must be on Bank Letterhead with your name & or company name & amount of funds you have access to that you wish to spend up to. This letter of confirmation will have to be emailed to TEAM Auctions.
- Internet Bidding Fees: 5% up to a max of \$1,500 per item
- If you are the successful bidder, to meet the obligations set by the federal government, you will be asked to verify your identification. You will also need to provide us with your lawyer info to complete the real estate transaction.

LICUI ICUTE DE DI IDCUACE CONTRACT

HIGHLIGHTS OF PURCHASE CONTRACT					
Completion Day	13 May 2022 -Tenancy at Will Agreement when purchase contract signed and deposit received \$ 10,000 (non-refundable) bank draft or approved payment payable to Moore's Agri-Trade Ltd due from successful bidder upon close of bidding / signing of purchase contract. Cash and virtual currency will not be accepted.				
Deposit					
Conditions	There are no Buyer Conditions.				
Additional Terms	 The property sells as is with no warranties of any kind whatsoever as to the conditions or fitness of the Property, environmental or otherwise. Real Property Report will not be provided. 				
	• Access is along undeveloped road allowance on east side of property. Developed Range Road 185 ends 0.8				

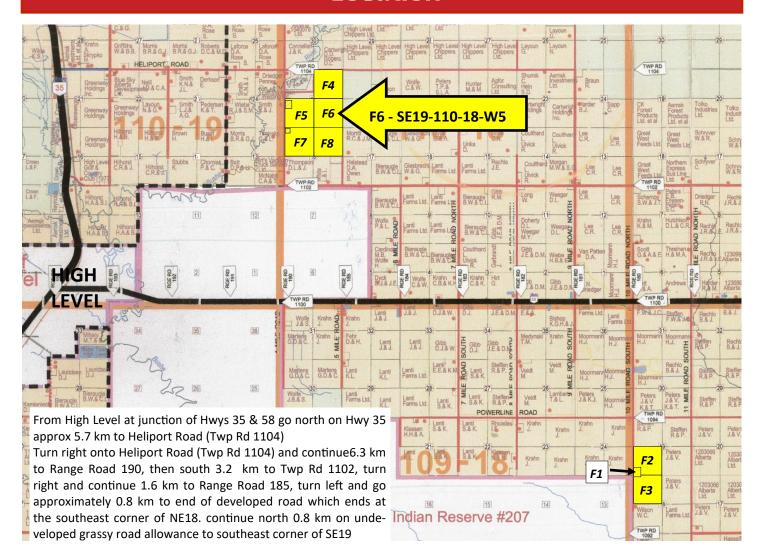


- Buyer & Seller understand that the transfer of title may be delayed due to processing at Land Title Office & agree to a later closing date (due to land title office delays only) without penalty to either party. Tenancy at Will Agreement allows buyer early access to land prior to closing.

Copy of Purchase Contract is available - call 780-898-0729

Contract must be signed by successful bidder upon bidding closing

Location



Lot Number	Quarter	Section	Township	Range	W of Meridian	Acres
F1	PLAN 9 Locat	13.29				
F2	SW	19	109	17	5	149.77
F3	NW	18	109	17	5	156.95
F4	NE	19	110	18	5	156.34
F5	SW	19	110	18	5	148.07
F6	SE	19	110	18	5	160
F7	NW	18	110	18	5	153.03
F8	NE	18	110	18	5	159

Municipality	Mackenzie County
Legal Description	SE19-110-18-W5
Land Size	160 acres
Land Use Zoning	Agricultural
Property Taxes	\$244.91(2021)
Deposit	\$10,000
Possession	13 May 2022 Tenancy at Will Agreement when purchase contract signed and deposit received

SE19-110-18-W5 - 160 acres





Property Photos



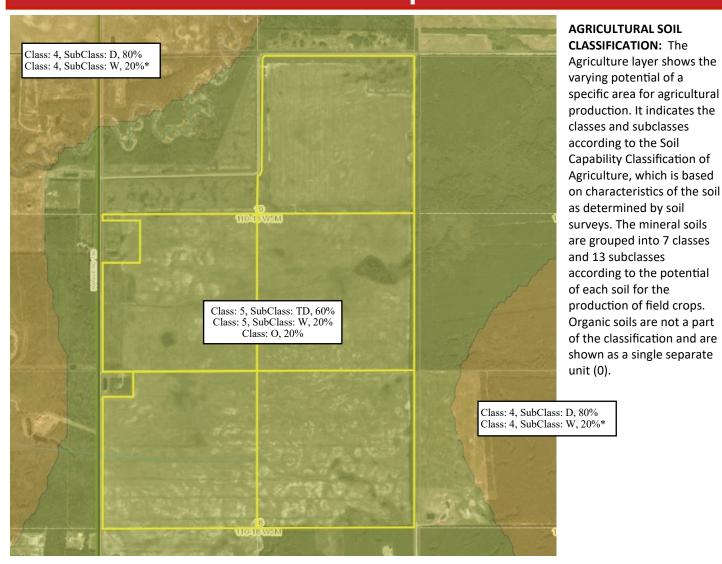


Property Photos





Soil Map



1.2 AGRICULTURAL SOIL CLASSES

CLASS	DESCRIPTION
CLASS	DESCRIPTION

- 1 No significant limitations in use for crops
- Moderate limitations that restrict the range of crops or require moderate conservation practices.
- Moderately severe limitations that restrict the range of crops or require special conservation practices
- Severe limitations that restrict the range of crops or require special conservation practices
- Very severe limitations that restrict capability in producing perennial forage crops. Improvement practices are feasible.
- 6 Capable only of producing perennial forage crops and improvement practices are not feasible
- 7 No capacity for arable culture or permanent pasture
- Organic Soils (not placed in capability classes)

1.3 Agricultural Subclasses

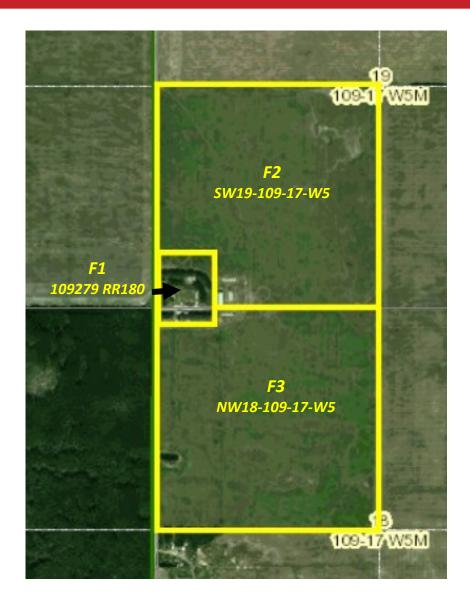
Subclass Description С Adverse Climate D Undesirable soil structure and/or low permeability Ε Erosion F Low Fertility Inundation by streams or lakes Τ Μ Moisture limitations Salinity Ν Ρ Stoniness Consolidated bedrock S Combinations of subclasses Т Topography **Excess Water** W

Soils having limitations resulting from the cumulative

effect of two or more adverse characteristics

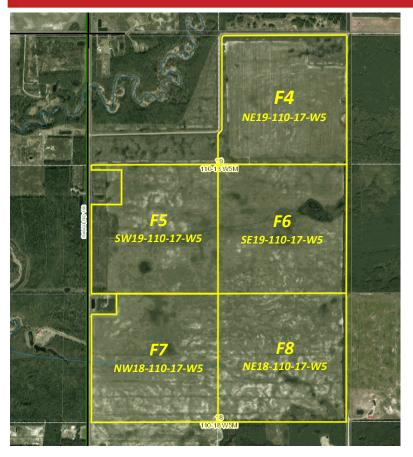
Χ

FRIESEN PROPERTIES to F1 to F3




Lot Number	Quarter	Section	Township	Range	W of Meridian	Acres
F1	PLAN 9721044 LOT 1 109279 RR180 Located on SW19/NW18-109-17-W5					13.29
F2	SW	19	109	17	5	149.77
F3	NW	18	109	17	5	156.95

FRIESEN PROPERTIES F4 to F8



						1
Lot #	Quarter	Sect	Twp	Rge	W of	Acres
F4	NE	19	110	18	5	156.34
F5	SW	19	110	18	5	148.07
F6	SE	19	110	18	5	160
F7	NW	18	110	18	5	153.03
F8	NE	18	110	18	5	159



teamauctions.com

TEAM AUCTIONS

Sekura Auctions Since 1966

Serving Western Canada!

BOOK YOUR AUCTION NOW!

Head Office – Drayton Valley, AB

Suite #101, 3351 50 St Drayton Valley, AB T7A 0C6 Phone: (780) 542-4337

Northern Alberta - Fairview, AB

Box 193 Fairview, AB TOH 1LO Phone: (780) 834-6888

Southern Alberta - Taber, AB

93080 RGE RD 182 Cranford, AB Phone: (403) 634-4189

British Columbia – Kelowna, BC

Kelowna, BC Phone: (250) 784-5504